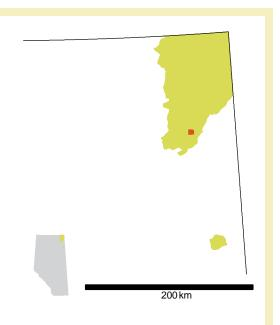


CRITERION





Canadian Shield

742

ESA CHARACTERISTICS

Natural Region(s):

Canadian Shield

Natural Subregion(s): Kazan Uplands River Basin(s):

Peace/Slave River

Area:

331.8 hectares **3.3** km²

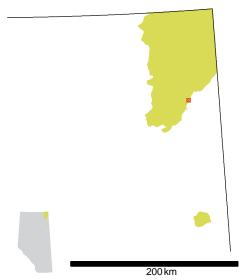
Density of Human Features:







- **c** Contains riparian areas along the six major rivers
- 6 Contains large natural areas
- 7 Contains sites of recognized significance



Canadian Shield

ESA CHARACTERISTICS

Natural Region(s):

Canadian Shield

Natural Subregion(s): Kazan Uplands

River Basin(s):

Athabasca River Peace/Slave River

Area:

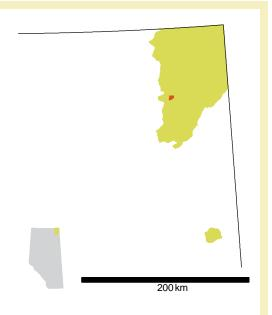
66.5 hectares **0.7** km²

Density of Human Features:



CRITERION





Canadian Shield

744

ESA CHARACTERISTICS

Natural Region(s):

Canadian Shield

Natural Subregion(s): Kazan Uplands River Basin(s):

Peace/Slave River

Area:

1,246.1 hectares **12.5** km²

Density of Human Features:

ELEMENTS OF CONSERVATION CONCERN

Birds

Fish

Peregrine falcon

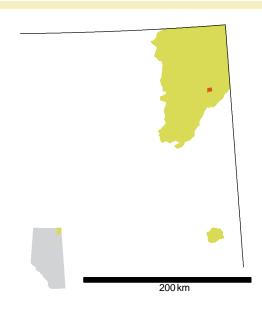
Shortjaw cisco

MUNICIPALITIES



CRITERION





ESA CHARACTERISTICS

Natural Region(s):

Canadian Shield

Natural Subregion(s): Kazan Uplands

River Basin(s):

Athabasca River Peace/Slave River

Area:

1,255.2 hectares **12.6** km²

Density of Human Features:

Well **0** heads/km² Road **0** km/km² Pipeline **0** km/km²

Canadian Shield

745

Birds

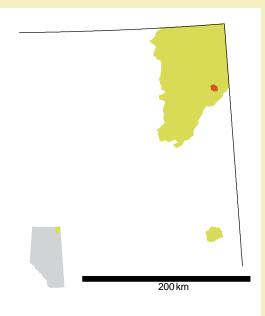
Black-backed woodpecker

MUNICIPALITIES



CRITERION





Canadian Shield

746

ESA CHARACTERISTICS

Natural Region(s):

Canadian Shield

Natural Subregion(s): Kazan Uplands **River Basin(s):** Athabasca River

Area:

4,289.7 hectares **42.9** km²

Density of Human Features:

Amphibians and Reptiles

Leopard frog

Liverworts

Barbilophozia attenuata

Barbilophozia kunzeana

Mosses

Leskeella nervosa

Maidenhair moss

Pseudobryum cinclidioides

Twisted bog moss

Ulota curvifolia

Vascular Plants

Branched cinquefoil

Carex lenticularis var lenticularis

Hudson Bay sedge

Northern oak fern

Polypodium sibiricum

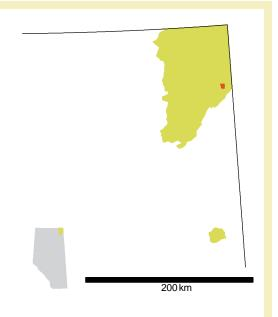
Short-tail rush

MUNICIPALITIES



CRITERION





Canadian Shield

747

ESA CHARACTERISTICS

Natural Region(s):

Canadian Shield

Natural Subregion(s): Kazan Uplands **River Basin(s):** Athabasca River

Area:

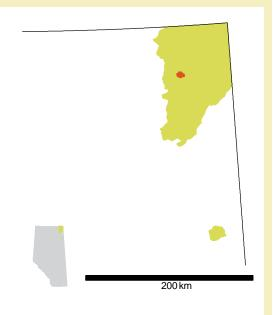
396.5 hectares **4.0** km²

Density of Human Features:



CRITERION





Canadian Shield

748

ESA CHARACTERISTICS

Natural Region(s):

Canadian Shield


Natural Subregion(s): Kazan Uplands River Basin(s):

Peace/Slave River

Area:

3,558.1 hectares **35.6** km²

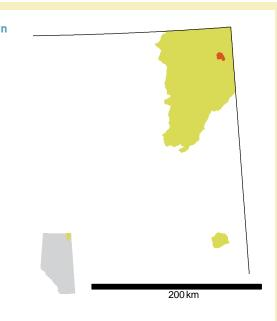
Density of Human Features:





CRITERION





Canadian Shield

749

ESA CHARACTERISTICS

Natural Region(s):

Canadian Shield

Natural Subregion(s): Kazan Uplands River Basin(s):

Athabasca River

Area:

5,559.3 hectares **55.6** km²

Density of Human Features:



CRITERION



200 km

Canadian Shield

750

ESA CHARACTERISTICS

Natural Region(s):

Canadian Shield

Natural Subregion(s): Kazan Uplands River Basin(s):

Peace/Slave River

Area:

4,747.9 hectares **47.5** km²

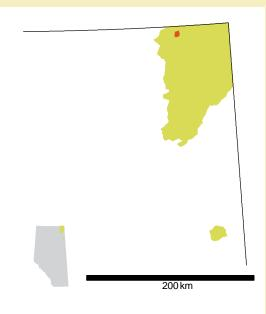
Density of Human Features:



CRITERION



7 Contains sites of recognized significance



Canadian Shield

751

ESA CHARACTERISTICS

Natural Region(s):

Canadian Shield

Natural Subregion(s): Kazan Uplands River Basin(s):

Peace/Slave River

Area:

1,902.4 hectares **19.0** km²

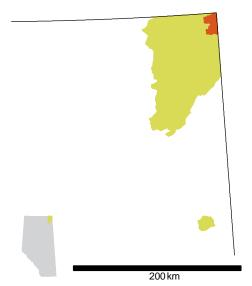
Density of Human Features:





✓ 1 Contains 13 element(s) of conservation concern ✓ 2 Contains rare or unique landforms Swinnerton Lake Area fault-line scarps 3 Contains habitat for focal species ✓ 4 Contains important wildlife habitat

- **5** Contains riparian areas
 - 🗌 a Contains headwater streams
 - **b** Contains intact riparian areas
 - **c** Contains riparian areas along the six major rivers
- 6 Contains large natural areas
- 7 Contains sites of recognized significance



Canadian Shield

ESA CHARACTERISTICS

Natural Region(s):

Canadian Shield

Natural Subregion(s): Kazan Uplands **River Basin(s):** Peace/Slave River Athabasca River

Area:

27,702.1 hectares **277.0** km²

Density of Human Features:

Birds

Mew gull Mosses

Brown moss Peat moss

Slender splachnum

Twisted bog moss

Ulota curvifolia

Vascular Plants

Hooker's cinquefoil

Northern quillwort

Polypodium sibiricum

Robbins' pondweed

Sand sedge

Small butterwort

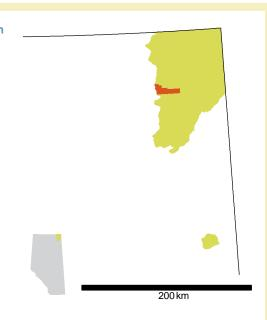
Umbellate sedge

MUNICIPALITIES





La Butte Creek Wildland Provincial Park



Canadian Shield

53

ESA CHARACTERISTICS

Natural Region(s):

Canadian Shield Boreal

Natural Subregion(s):

Kazan Uplands Peace-Athabasca Delta Northern Mixedwood River Basin(s):

Peace/Slave River

Area:

18,187.7 hectares 181.9 km²

Density of Human Features:

Insects

Ochre ringlet

Liverworts

Arnellia fennica Lophozia guttulata

Riccardia multifida

Riccia fluitans

Ricciocarpos natans

Mosses

Bartramia pomiformis

Cynodontium tenellum

Leskeella nervosa

Neckera pennata

Ulota curvifolia

Vascular Plants

Botrychium crenulatum

Botrychium michiganense

Capitate sedge

False dragonhead

Hooker's cinquefoil

Polypodium sibiricum

Sleepy catchfly

Square-stem monkeyflower

Umbellate sedge

Vegetation Communities

Cyperus-like sedge - water arum

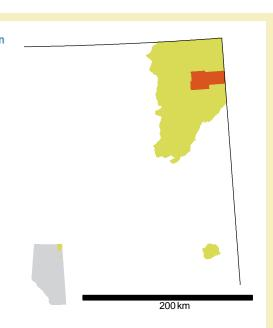
MUNICIPALITIES

Regional Municipality of Wood Buffalo

Northern manna grass - water parsnip - narrow leaved bur-reed







Canadian Shield

ESA CHARACTERISTICS

Natural Region(s):

Canadian Shield

Natural Subregion(s): Kazan Uplands

River Basin(s):

Athabasca River Peace/Slave River

Area:

70,305.5 hectares **703.1** km²

Density of Human Features:

Birds Mew gull Fish Deepwater sculpin Insects Cary's arctic Liverworts Barbilophozia kunzeana Mosses Cynodontium tenellum Globe-fruited splachnum Leskeella nervosa Neckera pennata **Vascular Plants** Blunt-leaved pondweed Dwarf grape fern Ground-fir Hooker's cinquefoil Large Canada St. John's-wort Leather grape fern Lens-fruited sedge Meadow bitter cress Northern quillwort Polypodium sibiricum Primrose Robbins' pondweed

MUNICIPALITIES

Regional Municipality of Wood Buffalo

Short-tail rush Sleepy catchfly Small butterwort Umbellate sedge Weak sedge **Vegetation Communities** Beaked sedge marsh

Sagina nodosa